# MINA NEWS MISSOURI MAPPERS ASSOCIATION

# **Letter from the President**

If you didn't come to the 2003 Missouri Mappers Conference, you really missed an exciting AND educational opportunity. You'll have the chance to read more about it in this issue of the newsletter but I wanted to share with you that I thought it was the best one I've attended since 1999. The change in location was a hit, so we've already made reservations for next years meeting to be held at the Holiday Inn Sun-Spree at Lake Ozark on August 4-6, 2004. In the next newsletter, we'll publish the results of the 2003 conference evaluations. Thank you to everyone who took the time to fill one out. It's feedback that really helps us plan a successful conference.

I'd like to thank last years board members for nominating me to be your leader for the next year. I will strive to carry out the work of the membership. With that in mind, I encourage you to contact me and give me some feedback about what you want to see in the next year for MMA. I can be reached at work 417-831-8430, home 417-788-8841

or by email grgpetersn@sbcglobal.net.

Let's welcome new board member and the 2004 Annual Meeting Chair, Stephen Daw who is the GIS Director for Shafer. Kline & Warren. We're excited to have him on board. He was recently on the Mid America GIS Consortium conference committee, so he has lots experience putting together educational meetings.

We're going to stick to the recent trend of three board meetings during the year, and we'll see if we can accomplish everything during those times. The schedule as it stands at the moment is October 3, 2003, March 5, 2004, and June 4, 2004 at the Phelps County Courthouse in Rolla. Directions are posted on the web-

www.missourimappers.org or contact our Secretary, Richard Brown at 417-831-8577. We will get started at 10am in the Multi-purpose room. All members and committee chairs (or representatives) are invited, and ENCOURAGED to participate. Please send any committee reports or business items to me at least three

days in advance so I can get them on the agenda.

Take a look at the enclosed committee list and you will see several new names. You might notice we've got a couple of committees with co-chairs. If you've ever served on a committee, you know there are usually one or two people who do all the work while there are others who sign up then don't participate. Then there are some committees that require a lot of work to get anything accomplished, like putting on the annual meeting or workshops, etc. It's best when one or two people don't have to do the work of ten people. With co-chairs they can each work with the committee members to encourage everyone to participate more fully.

We're going to see some new things coming from MMA and I am hopeful that it increases our membership numbers. This organization will thrive and grow if we want it to and if we are willing to do the work required. If we're not willing to do anything different or roll up our sleeves to get things accomplished, then it won't.

# **INSIDE THIS ISSUE:**

Letter from President	1
Annual Meeting Info	2
GIS Day 2003	2
MMA Golf Tourney	3
Committee List	5
Exec. Committee Info	5
Legislative Update	8
Membership Listing	10

I see many opportunities to cultivate the previous years of hard work the membership has invested into this organization. It's a solid foundation that provides a platform for us to continue to build on. Some of the things I'll ask the membership to consider this year is updating the by-laws, creating mission and vision statements and outlining a long range plan of goals to work toward. With decreasing budgets, we are going to have to compete with travel and training dollars more each year. If MMA is viewed as providing value to our employers, then it will be easier for us to justify our participation in workshops or the annual meeting. I look forward to serving you during the year of our 20<sup>th</sup> Anniversary.

Respectfully submitted, Jennifer Peterson

### What is the Missouri Mappers Association?

The Missouri Mappers Association is a nonprofit organization. Its purpose is to bring together those persons concerned with property mapping in state and local governments and private industry, to create a framework in which we:

- Cooperate in the investigation, study, discussion, and recommendation of improvements in property mapping and land record management.
- Promote the interchange of ideas and experiences.
- Improve the practice of property mapping and knowledge through education and training.
- Support legislation beneficial to property mappers and land record management.

# **Headlines from the 2003 Annual Meeting**

The 2003 MMA Annual Meeting was a huge success. We had beautiful weather and the atmosphere was unbeatable.

There were two workshops this year. The "Addressing" workshop, taught by Tim Haithcoat, had 27 attendees. The other on "Basic Mapping Techniques" presented by Larry Bollinger, had 23 attendees.

One hundred fifty eight people registered from 48 counties in Missouri. There also were participants from Illinois, Kansas and Iowa. Nineteen exhibitors displayed their products and proved to be very informative. This year Missouri Mappers received 15 door prize donations from Missouri businesses.

The annual meeting committee thanks Kara-Mid America, MJ Harden, Sanborn and Sidwell for their Happy Hour sponsorship. Thanks and recognition are extended to Kim Swisher who organized the vendors, Jim Kyle who arranged the golf tournament and Jennifer Peterson who enlisted the guest speakers. Thanks to Alice Lee, Maria Jaggie, Sherry Turner, Gladys Smith, Marti Suiter, Mark Reynolds and Stan Balsman who helped in some way to make this annual meeting successful.

Plans are underway for the 20th Annual Missouri Mappers meeting to be held at the Holiday Inn Sun Srpee Resort. Mark your calendars for August 4th, 5th and 6th, 2004.

Please visit the web site for updated information. We all look forward to seeing you next year.



2003 Awards

Fireball: Kevin Rasmussen

Mapper of the Year: Sandy Snelling, Camden Co. Annual Meeting: Belinka Novotny-Held, PMM Boss of the Year: Gene Zimmerman

Certificate of Appreciation: Bill Ringhausen



Providing high quality, cost-effective aerial mapping services to Missouri counties and cities.

Aerial Photography Digital Orthophotography

Ground and Airborne GPS/IMU Digital Planimetrics/Topography

LIDAR GIS Conversion and Support

Digital Terrain/Elevation Models Cadastral Mapping

38133 Western Parkway Willoughby. Ohio 44094 (440) 975-4230. F(440) 975-4238 map@kucerainternational com www.kucera-gis.com



# **GIS Day 2003**

The National Geographic Society has sponsored Geography Awareness Week since 1987 to promote geographic literacy in schools, communities, and organizations, with a focus on the education of children. GIS Day 2003 will be held on Wednesday, Nov. 19, 2003. Geography Awareness Week 2003 will be held November 16-22, 2003; the theme of this year's Geography Awareness Week is "Habitats."

"GIS Day 2003 will be held on Nov. 19, 2003"

In 2002, thousands of organizations hosted GIS Day events in countries all around the world. Through the combined

efforts of GIS Day 2002 participants, millions of children and adults were educated on GIS technology through geography.

GIS users and vendors are invited to join the National Geographic Society, the Association of American Geographers, the University Consortium for Geographic Information Science, the United States Geological Survey, The Library of Congress, Sun Microsystems, Hewlett-Packard, and ESRI in opening their doors for GIS Day. GIS Day 2003 will be held on Nov. 19, 2003.

MMA NEWS PAGE 3

# 2003—2004 MMA Committee List

#### **Executive:**

Jennifer Peterson, President Jennifer.Peterson@cityutilities.net
Barbara Kaszuba, Vice-President barbarak@ecarthage.com
Richard Brown, Secretary richard.brown@cityutilities.net
Kim Swisher, Treasurer kswisher@sanborn.com
Randy Lewis, Director Almapmkr@hotmail.com
Stephen Daw, Director daw@skw-inc.com
Patty Williams, Past President pwilliams@co.warren.mo.us

#### **Publication:**

Shane McDermott, Chair shanem@psba.com Gladys Smith glad@tri-lakes.net Barbara Kaszuba barbarak@ecarthage.com

#### **Information Technology:**

Kevin Rasmussen, Chair <a href="mailto:spidrman@fidmail.com">spidrman@fidmail.com</a>
Frank Adam <a href="mailto:spidrman@fidmail.com">spidrman@fidmail.com</a>
Frank Adam <a href="mailto:spidrman@fidmail.com">spidrman@fidmail.com</a>
Jacque Sisco-Thummel <a href="mailto:jssisco-thummel@zakcompanies.com">jssisco-thummel@zakcompanies.com</a>
Gary Morgan <a href="mailto:garyM@co.taney.mo.us">garyM@co.taney.mo.us</a>
Stephen Daw <a href="mailto:daw@skw-inc.com">daw@skw-inc.com</a>
Tim Bohn timb@surdex.com

#### Membership:

Gladys Smith, Chair <u>glad@tri-lakes.net</u> Stephanie Stevens, <u>trejothecat@hotmail.com</u> Kay Schenewark <u>cbenton@sospublicmail.state.mo.us</u>

#### **Annual Meeting:**

Stephen Daw, Chair daw@skw-inc.com
Jim Kyle, Golf doewiggler@aol.com
Janet Ritzinger, Golf
Sandy Estes, Putt Putt Tournament bsmestes@msn.com
Sherry Turner sherryt43@hotmail.com
Maria Jaggie, Decorations
Kim Swisher, Exhibitors kswisher@sanborn.com

#### **Certification:**

Belinka Novotny-Held, Chair bheld@jcao.org
Marti Suiter hicoassessor@positech.net
Linda Crane lcrane@boonecountymo.org
Tim Houtchens timh@co.taney.mo.us
Linda Reynolds LindaR@co.taney.mo.us
Stan Balsman sbalsman@semorpc.org
Jeff Davis jdavis@boonecountymo.org
Dan Roe assessor.gis@callawaycounty.org

#### Legislation:

Darryl King, Co-Chair montenty@socket.net
Kim Swisher, Co-Chair kswisher@sanborn.com
Shane McDermott shanem@psba.com
George Frink
Susan Oser
Dan Roe assessor.gis@callawaycounty.org

#### **Historical:**

Marti Suiter, Chair <u>hicoassessor@positech.net</u> Linda Crane <u>lcrane@boonecountymo.org</u> Robin Bartley <u>r\_bartley@wentzvillecity.org</u> Dan Reece <u>dreece@mail.win.org</u>

#### **Education:**

Kevin Kuhlmann, Chair <a href="mailto:innsbrookcity@centurytel.net">innsbrookcity@centurytel.net</a>
Brian Baker Co-Chair <a href="mailto:brianb@surdex.com">brianb@surdex.com</a>
Charlie Magruder <a href="mailto:cmagruder@novalistech.com">cmagruder@novalistech.com</a>
Linda Reynolds <a href="mailto:LindaR@co.taney.mo.us">LindaR@co.taney.mo.us</a>
Stacy Priest <a href="mailto:spriest@esri.com">spriest@esri.com</a>
Stan Moellers <a href="mailto:smoellers@sidwellco.com">smoellers@sidwellco.com</a>
Ryan Leonard <a href="mailto:rleonard@karaco.com">rleonard@karaco.com</a>

#### Awards:

Drevis Burke, Co-Chair Stephanie Stevens, Co-Chair trejothecat@hotmail.com

# MMA Conference Golf Tournament Results - by Jim Kyle

The MMA 3rd Annual Golf Tournament was held at the Bear Creek Valley Golf Course with 10 teams and 40 players turning participating. The weather was great and everybody had a great time. I want to personally thank all of the companies that donated prizes this year, without you we wouldn't have been able to award prizes. I also want to thank everybody that played this year, we had a great turnout. Maybe next year we will have even more teams participate. We had winners for A flight, B flight, 2 closest to the hold, long drive and longest putt. Here are this years winners:

A flight: Larry Schall, Mark Allen, Tom Sanders & Jim Angerer

B flight: Walter Ertz, Rodney Cope, Scott Shipman

& Rick Hanamm

Longest Drive: Jim Kyle

Closest to Hole #2: Robert Harley

Closest to Hole #16: Jim Angerer

Longest Putt: Roger Arnzen

Make Plans for next year. I believe we will be back at Lake of the Ozarks and we will likely play Bear Creek Valley again. We had a great turnout this year with the 12 Noon starting time and will likely start at the same time again next year.

# Ready to get on the GIS track?



Then select a GIS provider that can go the distance with you.

GIS is about <u>more</u> than software and data analysis. It's about parcel map compilation expertise, parcel map maintenance expertise, and GIS implementation experience. With more than 75 years mapping experience and more than 20 years GIS experience, it's simple: *GIS is what we do.* Sidwell is an employee-owned firm offering the most experienced staff in the industry, who are ready to work with you from project conception to implementation -- and beyond. To find out what Sidwell can bring to your GIS, contact us today.



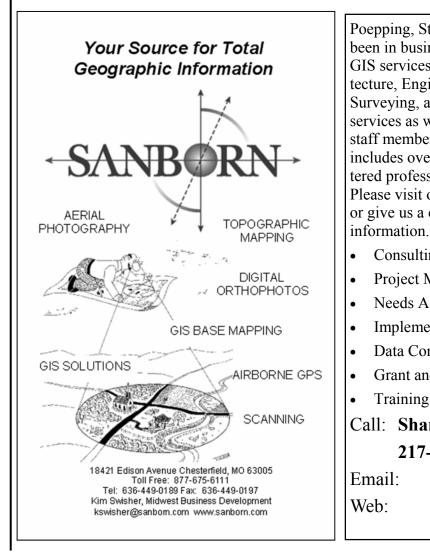
675 Sidwell Court St. Charles, IL 60174 630.549.1000 www.sidwellco.com

# **Executive Committee and Board Communications**

When I first got involved with MMA, I often wondered how people knew what was going on with the organization if they didn't attend the board meetings and something wasn't in the newsletter. It has recently become apparent that there have been times when Executive committee decisions weren't properly communicated to the membership. In an effort to change that, I've asked Shane McDermott, our new MMA News Editor to set aside space in each

newsletter so we can better keep you informed. As always, we welcome submissions, questions to be answered in the newsletter or interesting pieces of information to share. In the next issue we will publish some specific things we address at the next board meeting.

Jennifer Peterson, President



Poepping, Stone, Bach & Associates, Inc. has been in business since 1968. Providing not only GIS services, but Architecture, Engineering, Poepping, Stone, Surveying, and Planning services as well. With 50 staff members, which includes over 20 registered professionals. Architects, Engineers Planners & Surveyors Please visit our web site

- Consulting
- **Project Management**

or give us a call for more

- Needs Assessment
- **Implementation Plans**
- **Data Conversion**
- Grant and RFP Writing
- **Training**

Call: Shane McDermott, GIS Manager 217-223-4605 / 877-423-4605

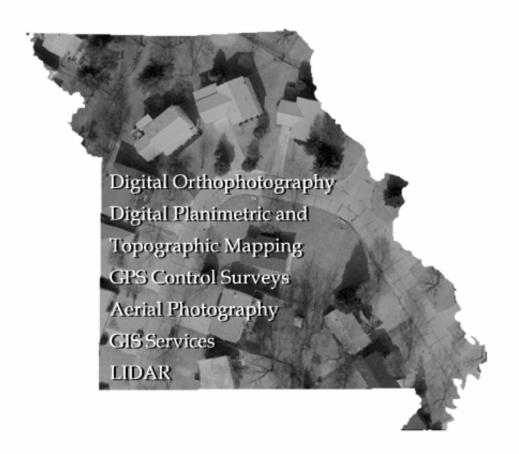
Email: shanem@psba.com

Web: www.psba.com

# Mapping Missouri since 1954.

Over the years, we've gotten to know Missouri quite well.

Between the NAIP Program and our St. Louis Metro
coverage, we've collected aerial photography for every inch
of Missouri. Whether it's a county-wide or a small engineering
project, call us today to see how we can serve you.





520 Spirit of St. Louis Blvd. • Chesterfield, MO 63005 voice - 636-532-3427 • fax - 636-537-9638 • www.surdex.com

### **Local News**

LOCAL CORPORATION AWARDED USDA\_CON-TRACT

St. Louis, **Missouri** — Surdex Corporation announced it has been awarded a \$2.7 million contract by the United States Department of Agriculture, Farm Services Agency, Aerial Photography Field Office for the 2003 National Agriculture Imagery Program (NAIP).

The project entails the acquisition of 1:40,000 scale color or color infrared aerial photography for the states of Missouri, Oklahoma and Kansas during the summer of 2003. Surdex will produce nearly 16,000 1 or 2-meter resolution digital orthophotos for the 220,000 square miles of coverage for a fall delivery.

Surdex's teammates include Keystone Aerial Services, M.J. Harden

and Associates, Tuck Engineering, Science Applications International Corporation (SAIC), Aerial Surveys International and John F. Kennefic Photogrammetric Consultants.

"This is one of the largest projects Surdex has undertaken and the award reflects the fact that our team has the experience, capability and capacity necessary to successfully accomplish the NAIP program objectives", said Ronald C. Hoffmann, president of Surdex Corporation. "Surdex and our teammates will be utilizing common tools and processes to ensure consistency throughout the effort."

Due to the aggressive NAIP schedule requirements, the project requires tight coordination for the acquisition of aerial photography and also the processing of the data into the deliverable products. Aerial photography acquisition, image

scanning, data processing, and quality control functions are distributed amongst the team members. Many of the processes and software tools have been developed by the Surdex research and development staff and have been conveyed to teammates for use on the project. These tools include Surdex's Collaborative Project Management System (CPMS), a web-based project management and status reporting system used by both the team and the client.

Founded in 1954, Surdex Corporation offers photogrammetric and LIDAR mapping as well as GIS services to a broad range of commercial, county/municipal, federal and department of defense/defense mapping clientele.

# **Calendar of Events**

What	When	Where
MMA Board Meeting	October 3, 2003	Phelps Co. Courthouse
SWMMA Meeting	October 9, 2003	Stone Co. GIS Dept.
Columbus Day	October 13, 2003	
Daylight Savings Time Ends	October 26, 2003	
Halloween	October 31, 2003	
Election Day	November 4, 2003	
Veterans Day	November 11, 2002	
Thanksgiving Day	November 27, 2003	
MMA Board Meeting	March 5, 2004	Phelps Co. Courthouse
MidAmerica GIS Symposium	April 18-22, 2004	Kansas City, Missouri
**go to http://magicweb.k	gs.ku.edu for more information	l
MMA Board Meeting	June 4, 2004	Phelps Co. Courthouse
MMA Annual Meeting 2004	August 4-6, 2004	Lake of the Ozarks

<sup>\*\*</sup>Contact Richard Brown (417) 831-8577 - richard.brown@cityutilities.net for more info on MMA Meetings\*\*

# **Update from the Legislative Committee**


This is a brief report on the legislative activities this summer.

I have been meeting with

several key legislators this summer as well as the Governor's Budget Director and budget administrators for the House and Senate. We have been explaining the need for funding to improvement of the technology in the assessor's offices. I have also met with the lobbyist for the school administrators. We have a meeting set up for September the 19th in Jefferson City with the Executive Board of the School Administrator's to explain our plight. Hopefully we will get them on board to support or at least not fight our attempts at getting our funding bill passed the next year. We will also be presenting our technology bill to the Missouri Association of

Counties for their endorsement at the annual Conference in November. I have a hearing in JC today on The Joint Committee on Education; the recommendation from this committee could have a great influence on funding for all assessors' offices though out the state.

Thanks,
Darrel King
Legislative Committee



estraction of the world leader in geographic information system (GIS) software for over 30 years. Estraction offers innovative solutions that will help you create, visualize, analyze, and present information better and more clearly. Organizations around the world, as well as local, state, and federal government agencies, use ESRI GIS software to make smart and timely decisions. ESRI offers GIS solutions to help you unlock the spatial component of your valuable data.

Find out how GIS can help your organization. www.esri.com • 1-800-447-9778 • info@esri.com

Copyright to 2002 ESRL All rights reserved. ESRI and the ESRI globe logo are trademarks of ESRI, registered in the United States and certain other countries, registration is pending in the European Community, www.earl.com and Gleat com are service marks of ESRI

# midamerica gis consortium



dAmerica

# MidAmerica GIS Symposium Hyatt Regency Crown Center ~ Kansas City, Missouri

April 18 - 22, 2004

Don't Miss This Educational Opportunity!

The MidAmerica GIS Symposium has become the Premier Regional GIS Event held in the Midwest because:

MAGIC is organized by GIS leaders in 7 states, focused on key issues of the day.

MAGIC is a forum where you learn from people just like yourself from communities large and small.

MAGIC attracts the top experts in many disciplines from around the country.

MAGIC provides technical education for all levels with emphasis on sharing data and experience.

Educational curriculums that will be offered include: Modern Public Safety Information, Administration & Management, GIS Application Toolbox & New Technologies, Web GIS, Local Government, Applied GIS, Multi-Jurisdictional Collaboration, and Data Warehousing & Distribution.

There will be 150+ educational presentations, 22 half & full day Short Courses before and after the Symposium, and energy-charging keynoters! This is your opportunity to get the best educational experience at the most affordable cost?

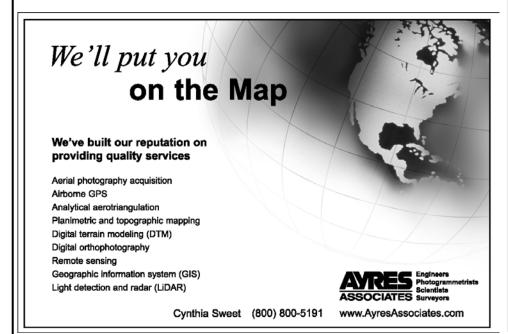
Full Registration: \$175 Daily Registration: \$100 Student Registration: \$50 Exhibitor Space (8'x10'): \$750 Sponsorship opportunites available

for information and a chance to WIN visit

http://magicweb.kgs.ku.edu

Visit our web site:

www.missourimappers.org



Web Links

The Related Links page on the MMA website is an excellent opportunity to showcase your organization's website. You can access the site through the link on the home page, or simply visit http://www.missourimapp ers.org/related.html. On the page, you will find links to useful software providers and online data sources as well as geographic publications, local government and MMA

If you would like to add vour website or know of any other interesting links, you may use the online submission form or simply email them to me at timb@surdex.com.

Vendors and Sponsors.

Tim Bohn, IT Committee

# Aerial Services, Inc.

Mapping Your World® since 1967



Geospatial Services Including:

- GIS Solutions
- Aerial Photography
- LIDAR
- County-wide Digital Orthos
- GPS Surveys-Ground & Airborne
- DEM/DTM Topographic Mapping
- Analytical Aerotriangulation
- Precision Scanning
- Data Conversion

Cedar Falls, Iowa & San Antonio, Texas Toll Free: 877-ASI-4GIS www.AerialServicesInc.com

#### To All MMA Members:

In August renewals notices were sent to each county with membership forms and several members renewed. Enclosed in this newsletter is a list of the membership. Most have been renewed but those that have not will receive this newsletter and then be taken off the mailing list. Please check to see if you are current and will continue receiving the MMA newsletter. If you want to renew just send your dues to: Gladys Smith, 5290 NE 50 RD, Osceola, MO 64776.

Thank you.
Gladys Smith
Membership Chairperson



# Sign up for a digital copy of the newsletter

In an effort to conserve paper, postage and printing costs the MMA Newsletter Committee would like to offer the services of a digital version of the MMA Newsletter. This is a voluntary program that would save a considerable amount of money for publication costs.

Those who sign up for the digital newsletter would receive the the upcoming issues of the newsletter by email instead of the paper version. The format would be a Adobe PDF file, which can be easily viewed and printed out.

If you are interested in receiving the next MMA newsletter in digital format, please subscribe to this service by emailing Shane McDermott at shanem@psba.com and provide him with your full name and email address.

Try it out and see if you like it. If you are unhappy with the digital version and would like to return to receiving it by regular version, simply send Shane McDermott an email requesting to be removed from the list and continue to receive the newsletter in the original paper format.

With funding and budgets as tight as they are, we really appreciate your participation in this effort

Thank you!

MMA Newsletter Staff

"This is not rubber sheeting!"

"This is truly a radical technological improvement. Pixxures' LineWorks is undistorted rectification."



Dave Gallaher, IT Development Director For Jefferson County, Colorado



Before

A fto

Most GIS users will face this problem sooner or later - vector data that doesn't align with new imagery. What good is great data if it doesn't work the way you need it?

Introducing Pixxures' LineWorks - a rapid and economical alignment service that ends the frustration of trying glean critical information from datasets that don't align properly. Pixxures' LineWorks is a service that allows your datasets to stay as accurate and up-to-date as the best dataset you own. By aligning your Planimetrics to your orthophotos, or aligning any of your vector data to your most accurate dataset, your GIS becomes more accurate, reliable, credible, and ...frankly...usable.

Multiple data layers. Annotations. It all can be aligned. Affordably.

"Pixxures' LineWorks preserves the spatial integrity and characteristics of your data - including annotation - while allowing vector data to be integrated from disparate sources."

- Dave Gallaher.

Too good to be true? Call us. We'll show you. 1-800-659-7947





1-800-659-7947

www.pixxures.com

info@pixxures.com

**Missouri Mappers Association** P.O. Box 1692 Jefferson City, MO 65102

> Catch us on the Web www.missourimappers.org



Missouri Mappers Association P.O. Box 1692 Jefferson City, Missouri 65102

We have plenty of ad space available for the upcoming issues. Please contact Shane McDermott for more information. Rates are as follows:

**Business Card** 3 Issues - \$25 Less Than 1/4 Page 3 Issues - \$50 3 Issues - \$100 1/4 Page 1/2 Page \$50 per Issue Full Page \$100 Per Issue

Be a newsletter sponsor with a 1/4 page advertisement on the

front page of one issue: \$250 Per Issue

#### **Article and News Submissions**

Article and news submissions for Shane C. McDermott, GIS Manager topics that cover issues that are important to all of us can be sent via email or snail-mail to the following address for consideration for future publications.

Poepping, Stone, Bach & Associates 100 S. 54th Street Quincy, IL 62301 217-223-4605

shanem@psba.com

